# 7 Basking Shark in the Northeast Atlantic (ICES areas 1–14)

## 7.1 Stock distribution

In the Northeast Atlantic, the basking shark *Cetorhinus maximus* is present from Iceland, and the White Sea (southern Barents Sea) southwards to the Mediterranean Sea and north-west Africa (Compagno, 1984; Konstantinov and Nizovtsev, 1980) with known aggregation sites around the UK and Ireland (Sims, 2008). WGEF considers that the basking shark in the ICES area exists as a single stock and management unit. However, the WGEF is aware of tagging studies showing both transatlantic and transequatorial migrations, as well as migrations into tropical areas and mesopelagic depths (Gore *et al.*, 2008; Skomal *et al.*, 2009; Braun *et al.*, 2018; Dewar *et al.* 2018). A genetic study by Hoelzel *et al.* (2006) indicates no differentiation between ocean basins, whereas Noble *et al.* (2006) suggested little gene flow between the northern and southern hemisphere.

There are two rough estimates of effective population size using genetics, one global, to take with caution, by Hoelzel *et al.* (2006), of 8200 individuals and one for the Irish Sea of 382 individuals. Lieber *et al.* (2019) suggest over 800 individuals frequenting Isle of Man waters at some point during the year. A recent study west of the UK, using photo identification (Gore *et al.*, 2016), showed very few re-sightings after one year (0.5%), and satellite tracking showed that basking shark show behavioural plasticity and that most individuals use only a small fraction of the time feeding in the surface (Gore *et al.*, 2016; Dohety *et al.*, 2017). These results point to a relatively large stock, and/or that the stock size may not be adequately traced by surface sightings.

# 7.2 The fishery

# 7.2.1 History of the fishery

The fishery for basking shark goes back as far as the middle or end of the 1700s, in Norwegian, Irish and Scottish waters (Strøm, 1762; Moltu, 1932; Parker and Stott, 1965; Myklevoll, 1968; McNally, 1976; Fairfax, 1998; See also the Stock Annex). Up to 1000 individuals may have been taken in Irish waters each year at the height of the fishery. Such intensive fisheries stopped during the mid-1800s when the species became very scarce.

The Norwegian fleet resumed the fishery in 1920. The landings increased during the 1930s as the fishery gradually expanded to offshore waters across the North Sea and south and west of Ireland, Iceland and Faroes. During 1959–1980, landings ranged between 1266 and 4266 individuals per year, but subsequently declined (Kunzlik, 1988). The geographical and temporal distribution of the Norwegian domestic basking shark fishery changed markedly from year to year, possibly as a consequence of the unpredictable nature of the shark's inshore migration (Stott, 1982).

In Irish waters, the basking shark fishery started again in 1947. Between 1000 and 1800 individuals were taken each year from 1951 to 1955 (an average of 1475 per year), but there was a decline in recorded landings from 1956. Average annual landings were 489 individuals from 1956–1960, 107 individuals from 1961–1965, then about 50–60 individuals per year for the remaining years of the fishery (Parker and Stott, 1965; McNally, 1976).

The Scottish fishery started in the 1940s. In all, around 970 sharks were taken between 1946 and 1953 (during a period when Norwegian vessels were also catching basking sharks in these waters).

From 1977–2007, an estimated total of 12 347 basking sharks were landed by Norway and Scotland, and of these Norway landed 12 014 individuals with an annual maximum of 1748 individuals landed in 1979.

There is no longer any directed fishery for basking shark within the ICES area. Since 2007, the species has been listed as a prohibited species on EU fisheries regulations (Council Regulation (EC) No 41/2006), for details and currently valid regulation see Section 7.2.4. Norwegian vessels have not reported landings since 2013, though they may land dead specimens but should release live specimens. Since 2013, reported landings have been < 1 tonne in total from all countries, with its maximum of 0.6 tonnes landed in 2017.

## 7.2.2 The fishery in 2020

No new information.

## 7.2.3 ICES advice applicable

ICES advice has been for a zero TAC since 2006. In 2012, ICES advised on the basis of the precautionary approach that there should be no landings of basking shark and that it should remain on the Prohibited Species List. In 2019, ICES advised that "when the precautionary approach is applied for basking shark in the Northeast Atlantic, no targeted fisheries should be permitted and bycatch should be minimized. This advice is valid for 2020 to 2023".

## 7.2.4 Management applicable

Article 14 of Council Regulation (EU) 2019/124 prohibits Union fishing vessels from fishing for, retaining on board, transhipping or landing basking shark in all waters. Article 50 of Council Regulation (EU) 2019/124 prohibits third-country vessels fishing for, retaining on board, transhipping or landing basking shark from EU waters.

Based on ICES advice, Norway banned all directed fisheries and landing of basking shark in 2006 in the Norwegian Economical Zone and in ICES subareas 1–14. The ban has continued since. During this period, live specimens caught as bycatch had to be released immediately, although dead or dying specimens could be landed. Since 2012, bycatch that is not landed should also be reported, and landings of basking sharks are not remunerated. Bycatch should be reported both in number of individuals and weight (since 2009).

Basking shark has been protected from killing, taking, disturbance, possession and sale in UK territorial (twelve nautical miles) waters since 1998. They are also protected in two UK Crown Dependencies: Isle of Man and Guernsey (Anon., 2002).

Sweden has forbidden fishing for or landing basking shark since 2004.

## 7.3 Catch data

### 7.3.1 Landings

Landings data within ICES subareas 1–14 from 1977–2020 are presented in Table 7.1, and Figure 7.1, since 2014: <1 t is landed. Landings of basking shark peaked in 1979 at a total of 5266 t, and declined rapidly towards 1988. Another peak in landings (1697 t) occurred in 1992. After the ban on directed fisheries in 2006–2007, annual landings declined to <30 t and are currently <1 t. Landings data from 1975–2014 by ICES subarea are shown in Figure 7.2.

Reported landings data come from UK (Guernsey) in 1984 and 2009, Portugal (1991–2007, 2010–2013, 2016), France (1990–2006, 2008–2010, 2014, 2017–2018) and Norway (1977–2008, 2011–2012). Most landings are from Subarea 2 and are taken by Norway. For Portugal and France, the reported landings were between 0.02 and 1.5 t. Landings for France in 2005 were higher, with 3.5 t.

Landings in numbers from Scotland and Norway (1977–2014) are presented in Figure 7.3. The trends are very similar to those of landings in biomass, with a first maximum of 1748 individuals in 1979, a second maximum of 573 individuals in 1992, and less than ten individuals after 2006.

The conversion factors used for Norwegian landings (liver and fin weight to live weight) were revised during WGEF 2008. Data from the Norwegian Directorate of Fisheries revealed that the nominal value of fins increased dramatically from 1979 to 1992, was variable during 1993–2005, and decreased after 2005. Table 7.2 shows old and revised numbers.

Table 7.3 shows the proportions (%) of landed basking sharks caught by various gears as reported to the Norwegian Directorate of Fisheries (1990–2011). During most of the 1990s, harpoon was the main gear, but remained at a relatively low level from 2000, except for 2005, which was the last year with a directed fishery. After the ban on directed fisheries in 2006, bycatch has been taken primarily in gillnets.

Further information on Norwegian landings of liver and fins, and corresponding official and revised landings in live weight and numbers are given in the Stock Annex.

#### 7.3.2 Discards

Limited quantitative information exists on basking shark discarded bycatch. However, anecdotal information indicates that this species is an incidental bycatch in gillnet and trawl fisheries and may be entangled in potting ropes. Most bycatch events occur in the summer as the species moves inshore. Total bycatch has not been estimated.

Normal discard observer programmes, such as DCMAP may not record bycatch of large animals such as basking sharks, if they fall or are removed from gear before the catch is brought on board the vessel. Fisheries observer programmes are not designed to account for rare species. (ICES, 2018).

Berrow and Heardman (1994) estimated 77–120 sharks were caught annually in the gillnet fishery in the Celtic Sea. These authors received 28 reports of specimens being entangled in fishing gear around the Irish coast in 1993. In the Isle of Man, bycatch in herring and pot fishery (entanglement in ropes) is estimated at 14–20 sharks annually. Bonfil (1994) estimated that 50 specimens were taken annually by the oceanic gillnet fleet in the Pacific Ocean. Fairfax (1998) reported that basking sharks are sometimes brought up from deep-water trawls near the Scottish coast during winter, and Valeiras *et al.* (2001) reported that of twelve basking sharks being incidentally caught in fixed entanglement nets in Spanish waters between 1988 and 1998, three sharks were sold at landing markets, three live sharks were released, and three dead sharks were discarded at sea. More detailed information can be found in the Stock Annex.

The French NGO APECS reported on 15 accidental catches from the Irish Sea, Atlantic Ocean and Mediterranean Sea (Jung *et al.*, 2012). More detailed information (catch location, gear, and biological data) are given in Table 7.4. This table also includes data on eleven bycatch events from the Norwegian coast, published in the Norwegian media (prior to 2013).

Accidental bycatch of three basking sharks were reported from The Smalls, Ireland (Division 7.g) in 2005. These sharks were released alive (Johnston, pers. comm. 2015). There are no other records of basking sharks in the Irish discard observer programme.

There were two records of basking shark caught (and discarded) in the English and Welsh commercial fisheries (Silva and Ellis, 2019). Both female specimens were caught (and discarded) by gillnetters, in the western English Channel in 2002 (382 cm T<sub>L</sub>) and in Bristol Channel in 2012 (378 cm T<sub>L</sub>).

In 2009, observers from French national observer programmes reported three accidentally caught, but released, basking sharks (*ca.* 4 m long). Two basking sharks were recorded in Division 6.a and one in Division 4.a. One individual (*ca.* 8 m long) was recorded in 2010 from Division 6.a

In April 2014, two basking sharks were stranded on south Brittany beaches: one male (5 m  $L_T$ , 650 kg) and one female (4 m  $L_T$ , 250 kg estimated). The female had a third of its dorsal body lacerated with a propeller.

Five basking sharks were caught and discarded by the Norwegian Coastal Reference Fleet in 2007–2009 (Vollen, 2010 WD). All specimens were caught in gillnets by vessels <15 m in ICES Subarea 2.

The requirement for EU fleets to discard all basking sharks accidentally caught results in a lack of information on these catches. Similarly, for Norway, although reporting of released basking sharks is mandatory, there is currently no operative mechanism to facilitate such reporting. A protocol for the standardised recording of bycatch and biological information from bycatch would benefit any future assessments of the stock.

## 7.3.3 Quality of the catch data

The official Norwegian conversion factor used to convert from liver weight and fin weight to live fish was revised in 2008 (Table 7.2). The official Norwegian landing statistics were unchanged from 1977 to 1999, but from 2000–2008 the revised landings figures are applied. Further information on the revision of the conversion factor is included in the Stock Annex.

#### 7.3.4 Discard survival

Limited information available, and national observer programmes could usefully collect data on fate (released alive/released dead) of basking shark specimens caught.

# 7.4 Commercial catch composition

There is some information on minimum, maximum and median weight of livers and fins, and corresponding live weights of individual basking sharks landed in Norway during 1992–1997. This information is included in the Stock Annex.

### 7.5 Commercial catch-effort data

There are no effort or CPUE data available for recent years. Historical CPUE data from the Norwegian fishery (1965–1985) are given in the Stock Annex.

# 7.6 Fishery-independent surveys

Several countries, e.g. Norway, Denmark, Ireland, conduct scientific whale-counting surveys. Observations of basking sharks are normally recorded in these surveys.

The Norwegian whale-counting survey observed a total of 87 basking shark in the Norwegian Sea during the period 1995–2014. Sightings seem to be heavily dependent on weather conditions, and 82 of the 87 sightings were made within nine short time periods (hours or 1–2 d). No apparent trends could therefore be identified. A number of Norwegian commercial vessels regularly report observations of whales, and a request to report basking shark sightings might yield useful effort-related data. The Norwegian Shark Alliance (HAI Norge) has collected online public sightings of basking sharks from 2011–2014. The Institute of Marine Research (IMR) started collecting public sighting data through an online reporting system from summer 2019 and bycatch incidents from media reports, and validated data will be provided in 2020.

A national sightings program also exists along French coastlines, including all scientific survey reports (managed by APECS). Between 40 and 270 sightings are recorded each year, mostly reported by sailors and fishers. Sightings occur mainly from April to June, and the major area is the southern and western coasts of Brittany. Early sightings are reported off the island of Corsica in February–March; in 2011 one basking shark was reported in Saint Pierre et Miquelon.

There are sightings programmes in the UK (Marine Conservation Society, 2003; Southall *et al.*, 2005; and the Shark Trust, <a href="https://recording.sharktrust.org/sightings/search\_database">https://recording.sharktrust.org/sightings/search\_database</a>), and in Ireland through the Irish Basking Shark Study Group and the Irish Whale and Dolphin Group.

In Scotland, Whale and Dolphin Trust for Hebrides and North West Scotland, runs a sighting programme; Sea Watch Foundation is doing so for the Northern islands and northeast Scotland coasts. Basking Shark Scotland collates public sightings data.

# 7.7 Life-history and other relevant information

A summary of the knowledge of basking shark habitat, reproduction, growth and maturity, food and feeding, and behaviour can be found in the Stock Annex.

Basking sharks undertake extensive horizontal and vertical movements throughout the year (Sims *et al.* 2003; Sims, 2008) with a variety of spatio-temporal movement patterns and distances (Doherty *et al.*, 2019; Dolton *et al.*, 2020) and seasonal patterns (Doherty *et al.*, 2019). Marked interannual and intra-annual variability of basking shark sightings have been reported, with significant correlation between the duration of the sightings season in each year and environmental/climatic factors like the North Atlantic Oscillation (Couto *et al.*, 2017; Witt *et al.*, 2012).

The Irish and Celtic Seas are important areas and studies show important migration corridors for sharks moving between NW Scotland, Isle of Man, SW England and western France (Berrow and Johnston, 2010 WD; Stéphan *et al.*, 2011, Lieber *et al.*, 2019).

In a study from 2008, the Irish Basking Shark Study Group tagged two basking sharks with archival satellite tags (Berrow and Johnston, 2010 WD). Both sharks remained on the continental shelf for most of the tagging period; 'Shark A' spent most time in the Irish and Celtic Seas with evidence of a southerly movement in winter to the west coast of France, whilst the movements of 'Shark B' were more constrained, remaining off the southwest coast for the whole period with locations off-the-shelf edge and in the Porcupine Bight (Figure 7.4). The greatest depths recorded were 144 m and 136 m, respectively, demonstrating that although 'Shark B' was located over deep water off-the-shelf edge, it was not diving to large depths. The sharks were within 8 m of the surface for 10% and 6% of the time. The study demonstrated that basking sharks were present and active in Irish waters throughout the winter period.

Skomal *et al.* (2009) shed further light on apparent winter 'disappearance' of basking shark. Through satellite archival tags and a novel geolocation technique they demonstrated that sharks tagged in temperate feeding areas off the coast of southern New England moved to the Bahamas, the Caribbean Sea, and onward to the coast of South America and into the southern hemisphere.

When in these areas, basking sharks descended to mesopelagic depths (200–1000 m) and in some cases remained there for weeks to months at a time. The authors concluded that basking sharks in the western Atlantic Ocean, which is characterized by dramatic seasonal fluctuations in ocean-ographic conditions, migrate well beyond their established range into tropical mesopelagic waters. In the eastern Atlantic Ocean, however, only occasional dives to mesopelagic depths have been reported in equivalent tagging studies (Sims *et al.*, 2005). It is hypothesized that in this area, the relatively stable environmental conditions mediated by the Gulf Stream may limit the extent to which basking sharks need to move during winter to find sufficient food.

The NGO APECS and the Manx Basking Shark Watch tagged ten basking sharks in 2009 (Stéphan *et al.*, 2011). The sharks were tagged with pop-up archival tags (MK10PAT, Wildlife Computers). Eight tags were deployed around the Isle of Man in the Irish Sea and two in the Iroise Sea (West Brittany, France). All the sharks tagged in the Irish Sea moved south, within the Irish Sea or Celtic Sea, and one to the southern Bay of Biscay (Figure 7.5). One of the tags set in the Irish Sea in 2009 popped off after five days but the second after 38 days. During this short period, the shark moved quickly northwards past the west coast of Ireland to western Scotland. This study confirmed that at least some sharks are present in coastal waters during the cold season (October to March). They are then found in deeper waters, while continuing to perform daily vertical migrations. However, one particularly significant sector of winter distribution does emerge: the northwestern part of the Celtic Sea where basking sharks are especially distributed at depths of 50–100 m during the cold season (Figure 7.5). The track of one shark tagged in Brittany confirms that some sharks sighted at the entrance to the Channel can swiftly reach the waters of the Hebrides via the west of Ireland (Figure 7.5).

Since 2011, APECS have tagged two further sharks off south Brittany, a 7.5 m male in April 2011 and a 6.5 m female in June 2013. These tags popped off after 35 and 76 days, respectively. The first one moved about 150 nm west of the tagging location to the northern Bay of Biscay, and the second one in the Celtic Sea, about 40 nm south of Ireland. In May 2016, two SPOT tags were deployed on adult animals south of Brittany; the 6.5 m female showed up in May 2017 in the southern of Bay of Biscay after spending the winter off the Moroccan coast.

The Manx Basking Shark Watch also deployed tags in 2008 and 2011–2013 and have four basking sharks equipped with SPOT5 tags that can be tracked on the Wildlife Tracking website. The Irish Basking Shark Study Group also performed tagging in 2012 and 2013.

SPOT Tagging technology has been successfully applied in the Inner Hebrides (West Scotland) on basking shark since 2012: nine SPOTs were deployed in July 2012 (Witt *et al.*, 2013). Recent analyses (Witt *et al.*, 2016), revealed various spatio-temporal patterns in habitat use, from coastal movements to movements of thousands of kilometres (Figure 7.6). Long-distance movements of three adult basking shark from the Hebridean Sea to Madeira, Canary Islands and North African coasts were observed from SPOT and SPLASH-F tags. These represented movements of >3300 km (straight-line distance) over periods of 132–322 days. In contrast, other sharks demonstrated a degree of site fidelity to the Inner Hebrides (at various spatial scales) during the summer months (Figure 7.7). This study also lighted the importance of the Irish and Celtic Seas and important migration corridors for sharks moving from NW Scotland to the Isle of Man and southwest England.

# 7.8 Exploratory assessment models

No exploratory assessments have been undertaken.

### 7.9 Stock assessment

No stock assessment has been undertaken.

# 7.10 Quality of assessments

No assessments have been undertaken.

# 7.11 Reference points

No reference points have been proposed for this stock.

## 7.12 Conservation considerations

Basking shark is listed as "Endangered" on the Red List of European marine fish (Nieto *et al.*, 2015) and on the Norwegian Red List (Sjøtun *et al.*, 2010).

Basking shark was listed on Appendix II of the Convention on International Trade in Endangered Species (CITES) in 2002.

Basking shark was listed on Appendices I and II of the Convention on the Conservation of Migratory Species (CMS) in 2005.

Basking shark is listed on Annex I, Highly Migratory Species, of the UN Convention on the Law of the Sea (UNCLOS).

Basking shark was listed on the OSPAR (Convention on the protection of the marine environment of the Northeast Atlantic) list of threatened and/or declining species in 2004.

# 7.13 Management considerations

The current status of the stock is unknown. At present, there is no directed fishery for this species. Section 7.2.4 describes current fisheries management. WGEF considers that no directed fishery should be permitted unless a reliable estimate of a sustainable exploitation rate is available.

Proper quantification of bycatch, fate and discarding, in numbers and estimated weight, is required.

Where national legislation prohibits landing of bycaught basking sharks, measures should be put in place to ensure that incidental catches are recorded by (estimated) weight and number, and carcasses or biological material made available for research.

### 7.14 References

Anon. 2002. Convention on International Trade in Endangered Species (CITES), 2002. Inclusion of Basking Shark *Cetorhinus maximus* in Appendix II. Proponent: United Kingdom (on behalf of the Member States of the European Community). 12th Meeting of the Conference of Parties Proposal 36.

Braun, C., Skomal, G. and Thorrold, S. 2018. Integrating archival tag data and a high-resolution oceanographic model to estimate basking shark (*Cetorhinus maximus*) movements in the western Atlantic. Frontiers in Marine Science, 5, p.25.

Berrow, S. D. and Heardman, C. 1994. The basking shark *Cetorhinus maximus* (Gunnerus) in Irish waterspatterns of distribution and abundance. *Proceedings of the Royal Irish Academy*, 94B: 101–107.

Berrow, S. D. and Johnston, E. 2010. Basking shark telemetry and tracking in Ireland. Working document for ICES Elasmobranch Working Group (WGEF) 2010.

- Bonfil, R. 1994. Overview of world elasmobranch fisheries. FAO Fisheries Technical Paper 341. FAO, Rome.
- Compagno, L. J. V. 1984. FAO Species Catalogue. IV. Sharks of the World. 1. Hexanchiformes to Laminiformes. Food and Agriculture Organisation of the United Nations, Rome.
- Couto, A., Queiroz, N., Relvas, P., Baptista, M., Furtado, M., Castro, J., Nunes, M., Morikawa, H. and Rosa, R., 2017. Occurrence of basking shark *Cetorhinus maximus* in southern Portuguese waters: a two-decade survey. Marine Ecology Progress Series, 564, pp.77-86.
- Dewar, H., Wilson, S. G., Hyde, J. R., Snodgrass, O. E., Leising, A., Lam, C.H., Do-mokos, R., Wraith, J. A., Bograd, S. J., Van Sommeran, S. R., and Kohin, S. 2018. Basking Shark (*Cetorhinus maximus*) Movements in the Eastern North Pacific Determined Using Satellite Telemetry. Front. Mar. Sci. 5:163. doi: 10.3389/fmars.2018.00163
- Doherty, P. D. *et al.* Long-term satellite tracking reveals variable seasonal migration strategies of basking sharks in the north-east Atlantic. *Sci. Rep.* 7, 42837; doi: 10.1038/srep42837 (2017)
- Dolton, H. R., Gell, F. R., Hall, J., Hall, G., Hawkes, L. A., and Witt, M. J. 2020. As-sessing the importance of Isle of Man waters for the basking shark *Cetorhinus maximus*. Endangered Species Research, 41, pp.209-223.
- Fairfax, D. 1998. The basking shark in Scotland: natural history, fishery and conservation. Tuckwell Press, East Linton, Scotland. 206 pp.
- Gore, M., Rowat, D., Hall, J., Gell, F. R. and Ormond, R. F. 2008. Trans-Atlantic migration and deep mid-ocean diving by basking shark. *Biology Letters*, 4: 395–398.
- Gore, M. A., Frey, P. H., Ormond, R. F., Allan, H. and Gilkes, G. (2016) Use of Photo-Identification and Mark-Recapture Methodology to Assess Basking Shark (Cetorhinus maximus) Populations. PLoS ONE 11(3): e0150160. doi:10.1371/journal.pone.0150160
- Hoelzel, A. R., Shivji, M. S., Magnussen, J., and Francis, M. P. 2006. Low worldwide genetic diversity in the basking shark (*Cetorhinus maximus*). *Biology Letters*, 2: 639–642.
- ICES. 2018. Report of the Working Group on Commercial Catches (WGCATCH), 6-10 November 2017, Kavala, Greec. ICES CM 2017/SSGIEOM:09. 132 pp.
- Jung, A., Wargnier, A., Stéphan, E. and Lefranc, A. 2012. APECS Elasmobranch observation programs off French coasts. Working Document. ICES Working Group on Elasmobranch Fisheries. WD2012-06; 3 pp.
- Konstantinov, K. G. and Nizovtsev, G. P. 1980. The basking shark *Cetorhinus maximus*, in Kandalaksha Bay of the White Sea. Journal of Ichthyology, 19: 155–156.
- Kunzlik, P. A. 1988. The Basking Shark. Scottish Fisheries. Information Pamphlet, No. 14. Department of Agriculture and Fisheries for Scotland. Aberdeen.
- Lieber, L., Hall, G., Hall, J., Berrow, S., Johnston, E., Gubili, C., Sarginson, J., Francis, M., Duffy, C., Wintner, S. P., and Doherty, P. D. 2020. Spatio-temporal genetic tagging of a cosmopolitan planktivorous shark provides insight to gene flow, temporal variation and site-specific re-encounters. Scientific reports, 10(1), pp.1-17.
- Marine Conservation Society. 2003. Marine Conservation Society basking shark watch report 1987–2001. Ross-on-Wye, UK: Marine Conservation Society.
- McNally, K. 1976. The Sun-Fish Hunt. Blackstaff Press, Belfast.
- Moltu, P. 1932. Fiskarsoge for Sunnmøre och Romsdal. Sunnmørsposten aktietrykk.
- Myklevoll, S. 1968. Basking shark fishery. Commercial Fisheries Review, 30: 59–63.
- Nieto, A., Ralph, G. M., Comeros-Raynal, M. T., Kemp, J., Garcia Criado, M., *et al.* (2015). European Red List of marine fishes. Luxembourg: Publications Office of the European Union, iv + 81 pp.

- Noble, L. R., Jones, C. S. Sarginson, J., Metcalfe, J. D., Sims, D. W. and Pawson, M. G. 2006. Conservation Genetics of Basking Sharks. Final Report for Defra Tender CR0288. Report to Wildlife Species Conservation Division, Defra, UK.
- Parker, H. W. and Stott, F. C. 1965. Age, size and vertebral calcification in the basking shark *Cetorhinus maximus* (Gunnerus). *Zoologische Mededelingen*, 40: 305–319.
- Silva, J. F. and Ellis, J. R. 2019. Bycatch and discarding patterns of dogfish and sharks taken in English and Welsh commercial fisheries. *Journal of Fish Biology*, 94: 966–980. https://doi.org/10.1111/jfb.13899.
- Sims, D. W., Southall, E. J., Richardson, A. J., Reid, P. C., and Metcalfe, J. D. 2003. Seasonal movements and behaviour of basking sharks from archival tagging: No evidence of winter hibernation. Mar. Ecol. Prog. Ser. 248, 187–196.
- Sims, D. W., Southall, E. J., Metcalfe, J. D. and Pawson, M. G. 2005. Basking Shark Population Assessment. Report to Global Wildlife Division, Defra, UK.
- Sims, D. W. 2008. Sieving a living: a review of the biology, ecology and conserva-tion status of the plankton-feeding basking shark *Cetorhinus maximus*. Advances in marine biology, 54, pp.171-220.
- Sjøtun, K., Fredriksen, S., Heggøy, E., Husa, V., Langangen, A., Lindstrøm, E-A., Moy, F., Rueness, J. and Åsen, P. A. 2010. Cyanophyta, Rhodophyta, Chlorophyta, Ochrophyta In: Kålås, J.A., Viken, Å., Henriksen, S. and Skjelseth, S. (Eds.) 2010. The 2010 Norwegian Red List for Species. Norwegian Biodiversity Information Centre, Norway.
- Skomal, G. B., Zeeman, S. I., Chisholm, J. H., Summers, E. L., Walsh, H. J., McMahon, K. W. and Thorrold, S. R. 2009. Transequatorial migrations by basking sharks in the western Atlantic Ocean. *Current Biology*, 19: 1019–1022.
- Southall, E. J., Sims, D. W., Metcalfe, J. D., Doyle, J. I., Fanshawe, S., Lacey, C., Shrimpton, J., Solandt J-L. and Speedie C. D. 2005. Spatial distribution patterns of basking sharks on the European shelf: preliminary comparison of satellite-tag geolocation, survey and public sightings data. Journal of the Marine Biological Association of the United Kingdom, 85: 1083–1088.
- Speedie, C. D., Johnson, L. A. and Witt, M. J. (2009). Report title. Basking Shark Hotspots on the West Coast of Scotland: Key sites, threats and implications for conservation of the species. Commissioned Report No. 339
- Stéphan E., Gadenne H. and Jung A. 2011. Sur\_les\_traces\_du\_requin\_pelerin. Satellite tracking of basking sharks in the North-East Atlantic Ocean. Final report. February 2011. 37pp. (<a href="http://www.asso-apecs.org/IMG/pdf/Final report">http://www.asso-apecs.org/IMG/pdf/Final report</a> Sur les traces du requin pelerin Feb 2011.pdf).
- Stott, F. C. 1982. A note on catches of basking sharks, *Cetorhinus maximus* (Gunnerus), off Norway and their relation to possible migration paths. *Journal of Fish Biology*, 21: 227–230.
- Strøm, H. 1762. Beskrivelse av fogderiet Søndmør. Del 1. Sorøe 1762.
- Valeiras J., Lopez, A. and Garcia, M. 2001. Geographical, seasonal occurrence, and incidental fishing capture of the basking shark *Cetorhinus maximus* (*Chondrichthyes*: *Cetorhinidae*). *Journal of the Marine Biological Association*, 81: 183–184.
- Vollen, T. 2010. The Norwegian Reference Fleet: Catch and discard of elasmobranchs. Working document for ICES Elasmobranch Working Group (WGEF) 2010.
- Witt, M. J., Doherty, P. D., Hawkes, L. A., Brendan J. Godley, B. J., Graham, R. T. and Henderson, S. M. 2013. Basking shark satellite tagging project: post-fieldwork report. *Scottish Natural Heritage Commissioned Report* No. 555.
- Witt, M. J., Hardy, T., Johnson, L., Mcclellan, C. M., Pikesley, S. K., Ranger, S., Richardson, P. B., Solandt, J.-L., Speedie, C., Williams, R. and Godley, B. J. 2012. Basking sharks in the northeast Atlantic: spatiotemporal trends from sightings in UK waters. *Marine Ecology Progress Series*, 459: 121–134.
- Witt, M. J., Doherty, P. D., Godley, B. J. Graham, R. T. Hawkes, L. A. and Henderson, S. M. 2016. Basking shark satellite tagging project: insights into basking shark (*Cetorhinus maximus*) movement, distribution and behaviour using satellite telemetry. Final Report. *Scottish Natural Heritage Commissioned Report No.* 908.

Table 7.1. Basking shark in the Northeast Atlantic. Total landings (t) of basking sharks in ICES subareas 1–14 (1977–2020)\*. "."=zero catch, "+" = <0.5 t. Data for 2020 updated following Data Call.

Year	1 & 2	3 &4	5a	5b	6	7	8	9	10	12	14	TOTAL
1977	3680											3680
1978	3349			14		278						3641
1979	5120					139	7					5266
1980	3642	•		83								3725
1981	1772			28								1800
1982	1970					186						2156
1983	967	734				60						1761
1984	873	1188				1						2062
1985	1465											1465
1986	1144											1144
1987	164							1				165
1988	96	10										106
1989	593							+				593
1990	781	116					1					897
1991	533	220					+	+				753
1992	1613	84					+	+				1697
1993	1374							+				1374
1994	920	157					+	1				1078
1995	604	23					1	1				629
1996	792						+	1				793
1997	425	43					2	1				471
1998	55						1					56
1999	31						1	1				33
2000	117						1	1				119
2001	80							2	1			83
2002	54	+						1				55
2003	128							1				129
2004	72							1	26			99
2005	218	+				2	1	2				223
2006	16					+	+	+				17
2007	26							+				26
2008	4						1					5
2009				1	+		+					1
2010				+	1			+				1
2011	2							+				2
2012	22		•					1				24
2013								+				+
2014						+						+
2015												

Year	1 & 2	3 &4	5a	5b	6	7	8	9	10	12	14	TOTAL
2016								+				+
2017						1						1
2018												
2019												
2020						+		+				+

<sup>\*</sup> The figures in the table are rounded. Calculations were done with unrounded inputs and computed values may not match exactly when calculated using the rounded figures in the table.

**ICES** 

Table 7.2. Basking shark in the Northeast Atlantic. Norwegian landings of liver (kg) and fins (kg) of basking shark (*Cetorhinus maximus*) during 1977–2008, estimated landings in live weight (conversion factors of 4.64 for liver and 40.0 for fins), estimated numbers of landed individuals (from landings of both liver and fins using an average weight per individual of 648.5 kg for liver and 71.5 kg for fins), ICES and Norwegian official landings (applying conversion factors of 10.0 for liver (1977–1995), 100.0 fins (1996–1999), 100.0 for fins (ICES 2000–2008), and 40.0 for fins (Norway 2000–2008)), and landings recommended used by ICES WGEF 2008. In 1995 and 1997, landings of whole individuals measuring 3760 kg (one individual) and 7132 kg (two individuals), respectively, were reported. These weights are included in the official and revised landings and in the estimation of landed numbers.

Year	Liver (kg)	Fins (kg)	Catch from liver (tonnes)	Catch from fins (tonnes)	Landed numbers (livers – fins)	ICES official landings (tonnes)	Norway official landings (tonnes)	Recommended by ICES WGEF 2008
1977	793 153	0	3680.2	0.0	1223	7931.5	7931.5	3680.2
1978	784 687	0	3640.9	0.0	1210	7846.9	7846.9	3640.9
1979	1 133 477	95 070	5259.3	3802.8	1748–1330	11 334.8	11 334.8	5259.3
1980	802 756	60 851	3724.8	2434.0	1238–851	8027.6	8027.6	3724.8
1981	387 997	27 191	1800.3	1087.6	598–380	3880.0	3880.0	1800.3
1982	464 606	31 987	2155.8	1279.5	716–447	4646.1	4646.1	2155.8
1983	379 428	24 847	1760.5	993.5	585–348	3794.3	3794.3	1760.5
1984	444 171	23 505	2061.0	940.2	685–329	4441.7	4441.7	2061.0
1985	315 629	16 699	1464.5	668.0	487–234	3156.3	3156.3	1464.5
1986	246 474	12 138	1143.6	485.5	380–170	2464.7	2464.7	1143.6
1987	35 244	3148	163.5	125.9	54–44	352.4	352.4	163.5
1988	22 761	1927	105.6	77.1	35–27	227.6	227.6	105.6
1989	127 775	10 367	592.9	414.7	197–145	1277.8	1277.8	592.9
1990	193 179	18 110	896.4	724.4	298–253	1931.8	1931.8	896.4
1991	162 323	18 337	753.2	733.5	250–256	1623.2	1623.2	753.2
1992	365 761	37 145	1697.1	1485.8	564–520	3657.6	3657.6	1697.1
1993	291 042	34 360	1350.4	1374.4	449–481	2910.4	2910.4	1374.4
1994	176 220	26 922	817.7	1076.9	272–377	1762.2	1762.2	1076.9
1995	10 450	15 571	52.2	626.6	17–219	108.3	108.3	626.6
1996	41 283	19 789	191.6	791.6	64–277	1978.9	1978.9	791.6
1997	57 184	11 520	272.5	467.9	90–163	1159.1	1159.1	467.9

Year	Liver (kg)	Fins (kg)	Catch from liver (tonnes)	Catch from fins (tonnes)	Landed numbers (livers – fins)	ICES official landings (tonnes)	Norway official landings (tonnes)	Recommended by ICES WGEF 2008	
1998	3	1366	0.0	54.6	19	136.6	136.6	54.6	
1999	20	770	0.1	30.8	11	77.0	77.0	30.8	
2000	51	2926	0.2	117.0	41	292.6	117.0	117.0	
2001	0	1997.5	0.0	79.9	28	199.7	79.9	79.9	
2002	0	1351.5	0.0	54.1	19	135.2	54.1	54.1	
2003	0	3191.5	0.0	127.7	45	319.2	127.7	127.7	
2004	0	1808.3	0.0	72.3	25	180.8	72.3	72.3	
2005	0	2180.5	0.0	87.2	30	218.1	87.2	87.2	
2006	0	160	0.0	6.4	2	16.0	6.4	6.4	
2007	0	653	0.0	26.1	9	65.3	26.1	26.1	
2008	0	98	0.0	3.9	1	9.8	3.9	3.9	

Table 7.3. Basking shark in the Northeast Atlantic. Proportions (%) of landed basking sharks caught in different gears as reported to the Norwegian Directorate of Fisheries from 1990–2011.

		Division 4.a							
Year	Harpoon	Gillnet	Driftnet*	Undefined nets	Bottom trawl	Danish seine	Hook and lines	Harpoon	Gillnet
1990	84.0		3.1					12.9	
1991	69.7		1.0					29.3	
1992	83.1		6.0		5.6		0.4	4.9	
1993	99.1	0.8			0.1				
1994	85.4							14.6	_
1995	89.8	6.5							3.7
1996	89.1	10.3		0.2		0.4	0.1		
1997	66.7	23.7					0.5	9.1	_
1998	67.2	28.5					4.4		
1999	9.1	81.8		7.8	1.3				
2000	33.4	58.7			7.8				_
2001		96.0			4.0				
2002	16.3	78.5			5.2				
2003	3.4	89.7			7.2				
2004		100.0							
2005	54.1	44.5		0.5	1.4				
2006		100.0							
2007		100.0							
2008		100.0							
2009									
2010									
2011		50.0					50.0		

 $<sup>{}^{*}</sup>$  These driftnets for salmon were banned after 1992.

Table 7.4. Basking shark in the Northeast Atlantic. Summary details of bycatch reported from France and Norway.

Nation	Day	Month	Year	Geog. area	Lat	Lon	Gear	Depth	Length	Weight (kg)	Comment	Source
France		May	2009	Mediterranean	42.935	3.063	Gillnet		6–7 m			Unpublished data - APECS
France		May	2009	Mediterranean	42.935	3.063	Gillnet		6–7 m			Unpublished data - APECS
France		May	2009	Mediterranean	42.935	3.063	Gillnet		6–7 m			Unpublished data - APECS
France	31	May	2009	Atlantic	47.768	4.211			2.5–3 m		Released alive	Unpublished data - APECS
France	18	Nov	2009	Atlantic	43.427	1.695			3.5–4 m		Discarded	Unpublished data - APECS
France	27	Apr	2009	Mediterranean	45.841	1.531	Bottom trawl	20 m			Discarded	Unpublished data - APECS
France	20	May	2009	Mediterranean	43.051	-3.391	Pelagic trawl	45 m	5 m		Discarded	Unpublished data - APECS
France	25	Jan	2010	Iroise Sea	48.549	5.124	Gillnet		4–5 m		Released alive	Unpublished data - APECS
France	8	May	2010	Atlanic	46.236	1.592	Gillnet		4.6 m		Discarded	Unpublished data - APECS
France	27	May	2010	Atlantic	47.247	2.964	Gillnet		3.4 m		Discarded, samples, museum collection	Unpublished data - APECS
France	30	May	2011	Mediterranean	43.328	-5.203	Gillnet		3–6 m		Released alive	Unpublished data - APECS
France	3	Aug	2011	Iroise Sea	48.233	4.483	Gillnet		3–6 m		Discarded, samples	Unpublished data - APECS
France	19	Apr	2011	Atlantic	47.760	4.205	Gillnet	30 m	3–6 m		Discarded, samples, immature	Unpublished data - APECS
France	6	May	2011	Atlantic	47.745	4.218	Gillnet		3–6 m		Released alive, genetic sample	Unpublished data - APECS
France	4	Nov.	2011	Celtic Sea					4 m		Genetic sample	Obsmer data
France	17	May	2013	Atlantic	47.780	4.210	Gillnet		3.3 m		Discarded, samples, immature male	Unpublished data - APECS
France	15	April	2014	Atlantic	47.78	3.77			5 m	650	Discarded	Media
Norway		Dec	2006	Atlantic	59.03	9.80	Gillnet	50 m	3.5 m	350	Approx. position	Media
Norway		Sep	2006	Atlantic	58.81	9.90	Gillnet		~4 m	500	Discarded, approx. position	Media
Norway		Aug	2007	Atlantic	61.97	5.02	Gillnet		4.5 m	250	Discarded, approx. position	Media
Norway			2007	Atlantic	64.13	8.20	Gillnet		4 m	500	Approx. position	Media
Norway		Sep	2007	Atlantic	58.45	8.86	Gillnet		4–5 m		Approx. position	Media
Norway		July	2008	Atlantic	68.11	14.18					Approx. position	Media
Norway		July	2008	Atlantic	62.36	47.00	Gillnet				Released alive, approx. position	Media

ICES | WGEF 2021

Nation	Day	Month	Year	Geog. area	Lat	Lon	Gear	Depth	Length	Weight (kg)	Comment	Source
Norway		July	2011	Atlantic	70.29	27.28	Gillnet		~10 m		Discarded, approximate position	Media
Norway		July	2011	Atlantic	71.11	23.96	Gillnet				Released alive, approx. position	Media
Norway		May	2012	Atlantic	68.78	11.86	Gillnet		~10 m	~1 t	Landed, approx. position	Media
Norway		May	2012	Atlantic	62.48	5.86	Gillnet				Landed, approx. position	Media
Norway	13	Sept	2014	Atlantic	65.60	12.10	Gillnet		12 m		Approx. position	Media

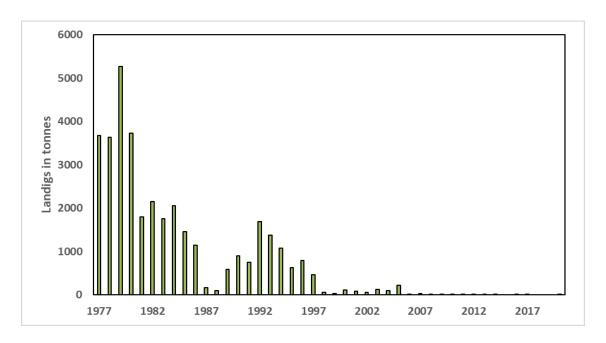


Figure 7.1. Basking shark in the Northeast Atlantic. Total landings (1000 t) of basking sharks in ICES subareas 1–14 from 1977–2020, since 2013: < 1 t landed.

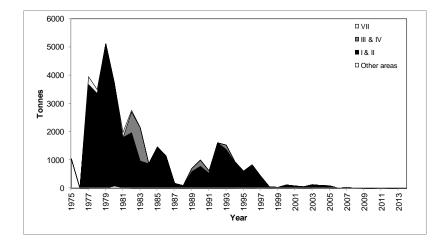


Figure 7.2. Basking shark in the Northeast Atlantic. Total landings (t) of basking sharks by ICES subareas (1–14) from 1975–2014.

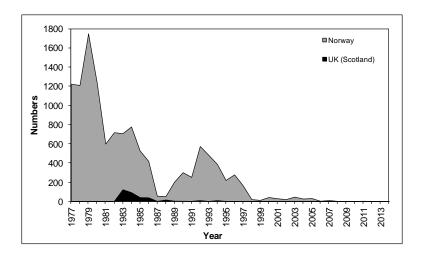


Figure 7.3. Basking shark in the Northeast Atlantic. Numbers of basking sharks landed by Norway and Scotland in ICES subareas 1–14 from 1977–2014.

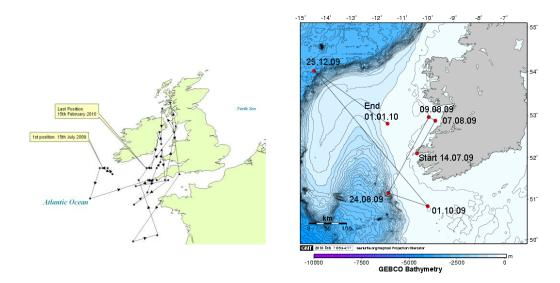


Figure 7.4. Basking shark in the Northeast Atlantic. Geolocations from basking shark A (left, sex = male) and B (right, sex = unknown). Source: Berrow and Jackson (2010 WD).

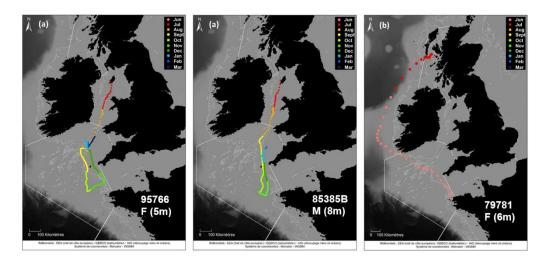


Figure 7.5. Basking shark in the Northeast Atlantic. Most probable tracks for (left) shark 95766 (5 m female) and (centre) shark 85385 (8 m male), tracked for more than 200 days and which stayed in the Irish Sea and Celtic Seas, and (right) most probable track for shark 79781 (6 m female) tracked for 38 days. Source: Stéphan et al. (2011).

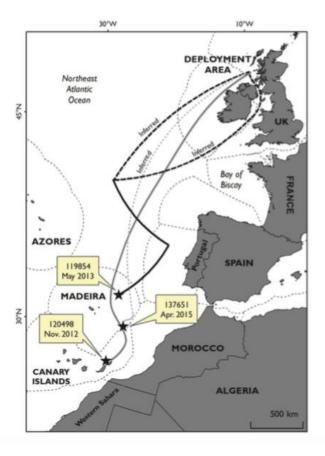


Figure 7.6. Basking shark in the Northeast Atlantic. Long-range movements of basking sharks from Scotland revealed by Argos satellite tracking. Two SPOT-tagged basking sharks in 2012 (119854, 120498) and one SPLASH-F tagged shark in 2014 (137651). Source: Witt et al. (2016).

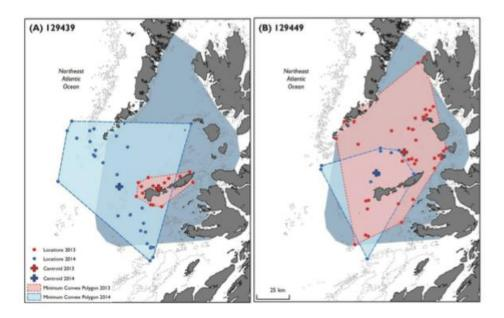


Figure 7.7. Basking shark in the Northeast Atlantic. Example distribution of two sharks showing inter-annual fidelity to the Hebridean Sea. Single highest quality Argos locations per day (red and blue circles for 2013 and 2014 respectively). Minimum convex polygons for data gathered in 2013 and 2014 (red and blue polygons respectively), geographic mean centroid of Argos locations for 2013 and 2014 (red and blue crosses respectively). Source: Witt *et al.* (2016).